Effects of Community Activities on Forest Resources: A focus On Echuya¹Central Forest Reserve in Rubanda District, Uganda.

By

Okwarikunda Prosper

Tel: +256775381310

Email: prosperokwarikunda@gmail.com Nkumba University, Natural Resources Department.

¹ Amelia Nabukonde, Head of Department, Natural Resources, Nkumba University +256788375466 amelianabu@gmail.com

(A) ABSTRACT

The study examined the effects of local community activities on forest resources of Echuya Central Forest Reserve in Muko Sub county Rubanda district. It was based on one objective that is; to examine the local community activities being carried out in areas around Echuya Central Forest Reserve. Results showed that; respondents reported to be practicing crop farming mainly in Kagaano (30%) and Ncundura (15%) parishes of Muko Sub County because of the availability of land for cultivation in these parishes. The respondents further explained that since these parishes are not congested, land is still available and fertile. Crops like Irish potatoes, sweet potatoes and sorghum are mainly considered for food and cash. Other economic activities like sand mining, animal rearing, stone quarrying and brick making are also practiced but in smaller quantities. Finally, the study findings highlighted that increasing forest resource extraction is a great socioeconomic and environmental challenge in Rubanda district. Basing on field observations and interviews, the increasing forest resource extraction could be as a result of increased population. Furthermore, areas with high population and much forest resources extraction such activities by the local community.

(B) LIST OF KEY WORDS

- (i) Effects
- (ii) Human activities
- (iii) Forest resources
- (iv) Echuya Central Forest Reserve
- (v) Rubanda District

(C) INTRODUCTION

Forestry is crucial to lives of millions of Ugandans especially the poorest sections of society. (Turyahabwe et al, 2019). The dependence of poor people on forest resources and their ability to improve their livelihoods through forestry has for long not been adequately recognized in Uganda. Benefits of forests and trees to people especially the poor has mainly focused on the numerous direct benefits in form of food, energy, employment, incomes, quality of life and increased resilience to shocks and stresses.

Forests are important for the role they play in society providing a range of ecological and socioeconomic functions. Ecological and regulating services include erosion prevention, moderation of extreme flows, sediment traps, climate modification, soil formation, maintenance of water tables in surrounding lands, and as centers of biodiversity and wildlife habitat. Socio-economic or provisioning services include food, medicines, water supply, fisheries, dry season grazing for livestock, nutrient and toxin retention, tourism, and so on. They are also important for recreational and spiritual reasons (Turyahabwe, 2016).

Community has largely been left behind in terms of forest conservation, particularly in forest resources conservation. There continues to be conflict between community and government in dealing with the issues of securing livelihood and protecting natural resources. It serves as a bottom-up approach which emphasizes the 'participation' of stakeholders in meeting local needs and at the same time, achieve sustainable management of natural resources (Fisher 1995:7, Borrini-Feyerabend et al.2014). In response, this study aimed at identifying the local community activities carried out in and around Echuya Central Forest Reserve.

(D) MATERIALS

(i) Camera

Some photographs were taken using a simple digital camera; the photos served as an illustration of the existing effects of community activities on forest resources of Echuya Central Forest Reserve.

(ii) Questionnaire

Questionnaires were used to collect data from households. The questionnaires were directly administered by the researcher himself in order to support the respondents who needed clarification of the questions. The questionnaires were structured, and designed with both open and closed ended questions.

(iii) Books and Pens

3

Some data was recorded down using pens into books for example, the quantitative part of the study for example; interviews were recorded down using books and pens for future reference purposes and proper data storage.

(iv) Interview guide

The researcher prepared and used a semi-structured interview guide to conduct direct personal interviews with technical staff involved in forest resources management. The guide had open ended questions where the respondents were free to elicit whatever they had to say about a given topic. Interviews also made it easy to fully understand someone's impression or experience.

(E) METHODS

(i) Research population

Respondents were selected from Muko sub-county particularly Kagaano, Ncundura and Karengyere because people there entirely depend on the forest for livelihoods. Muko sub-county was selected purposively, because it contained the highest number of communities (households) that live near the forest reserve (Tweheyo, 2018). Using Slovin's formula, a sample of 400 respondents has been determined from a population of 13346. The district forestry officer and district environmental officer, plus sub-county production coordinator of Muko were also selected purposively based on the nature of their work which relates to the topic under investigation.

(ii) Questionnaire Survey Method

This was used to collect primary data from households and it involved the use of a semistructured questionnaire. According to Etyang (2018) a questionnaire survey is mainly aimed at collecting quantitative data where the researcher designs questions related to study objectives.

(iii) Interview Method

This was used to collect primary data from technical staff including the District Forest officer, environmental officer, and 3 Parishes forest coordinators. This method was deemed appropriate since the mentioned category of staff had vital information yet had no time to fill in questionnaires. An interview guide was used to collect qualitative data.

(iv) Documentary Review Method

This was used to collect secondary data and was be guided by a documentary review checklist. Documents with literature relevant to forest management were analyzed as secondary sources of data to supplement primary data from survey and interview.

(v) Observation Method.

Some photographs were taken using a simple digital camera; the photos served as an illustration of the existing effects of community activities on forest resources of Echuya Central Forest Reserve.

(vi) Data Analysis

In this study after the necessary information was acquired and collected, Data was processed and analyzed through SPSS. Data was entered and edited at the end of each working day's field work. This ensured accuracy and consistence in information given by respondents.

(vii) Data Presentation

Data has been presented in form of tables, figures, plates and inferential statistics.

(F) RESULTS

(i) Distribution of respondents by parish

During the study, the research identified respondents in areas around Echuya central forest reserve correlated with the population statistics. As seen in figure 4.1, below, a significant number of respondents (40%)-160 respondents were from Karengyere parish-the most densely populated parish because of being a trading centre and 35% (140 respondents) from Kaagano parish and 25% (100 respondents) from Ncundura as shown below by the pie chart.

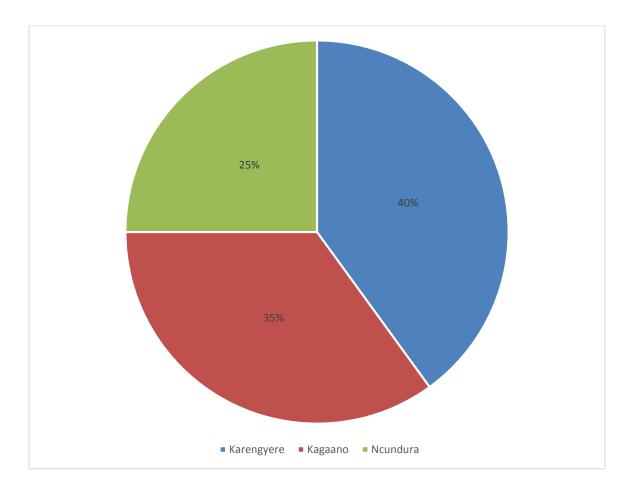


Figure 1: Distribution of Respondents per parish (Source: Primary data, 2021)

(ii) Household level of education and knowledge on forest resources management

There was a great correlation between the levels of education with basic knowledge on forest resources conservation and management practices. In Karengyere for instance, most respondents with a higher level of education have some knowledge on forest resources conservation and management unlike the other parishes. The literacy level of respondents has improved especially in the trading centre parish of Karengyere; however, this trading centre parish has the largest number of respondents with ordinary level education up to tertiary institutions (40%), Kagaano parish (35%) and Ncundura parish (25%) of the sample.

Table 1: Respondent's level of education and forest resources conservation and management knowledge.

PARISH	Percentage (%) of literate respondents (above primary level)	Knowledge on forest resources conservation Practices (Number of respondents)	
		YES	NO
Karengyere	40%	130	30
Kagaano	35%	120	25
Ncundura	25%	80	15
Total	100%	330	70

Source: (Primary data, 2021)

(iii) Distribution of settlement type by parish

Furthermore, the high concentration of businesses and people in Karengyere trading centre shows that most congested households (60%) are found in this parish with an increasing proportion of middle income settlements in the parishes of Kagaano and Ncundura respectively and this clearly relates to the level of tenancy and occupancy. In most trading centres of Uganda, most of the people are tenants who rent houses either for small scale businesses or living houses (UBOS, Report, 2017). In high and middle income zones, most households are landlords or permanent owners.

Parish	Number of households basing on settlement type			
	Congested households	Middle Income	High Income	
		households	households	
Karengyere	155	40	25	
Kagaano	65	30	15	
Ncundura	35	25	10	
TOTAL	255	95	50	

Table 2: Distribution of settlement type by parish

Source: (Primary data, 2021)

(iv) Age and sex distribution of respondents per parish

Most of the respondents were youth accounting for 2/3 of the total sample. Basing on the sample, Karengyere parish has 45% (72/160 respondents) of the inhabitants as youth, 52/140 respondents were middle aged and 36/100 respondents were the elderly. Kagaano parish with 35% (79/140 respondents) of the inhabitants as youth, 40/140 respondents were middle aged and 21/140 respondents were the elderly. Ncundura parish with 45/100 respondents as youth, 35/100 respondents middle aged and 20/100 respondents as the elderly.

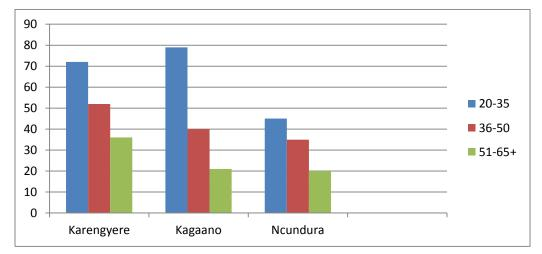


Figure 2: Distribution of the age of respondents per parish (Source: Primary data, 2021).

In relation to the gender dimension of respondents, a large proportion of the respondents were female (60%) to males (40%). According to the UBOS Report (2017), women are the major

social group in most districts of Uganda for example, Rubanda district in particular. The study considered a relatively higher percentage of women because they were the readily available group at the homesteads during the administering of respondent's questionnaire interviews. The largest percentage of female respondents was in Karengyere parish and the smallest was in Ncundura parish.

(v) Local community activities carried out around Echuya Central Forest Reserve.

The study identified various community activities practiced in areas around Echuya central forest reserve in Muko sub county, Rubanda district. It was established that crop farming was the predominant community activity practiced in the parishes of Kagaano and Ncundura to a larger extent.

During my study, about 45% of the respondents reported to be practicing crop farming mainly in Kagaano (30%) and Ncundura (15%) parishes of Muko Sub County because of the availability of land for cultivation in these parishes. The respondents further explained that since these parishes are not congested, land is still available and fertile. Crops like Irish potatoes, sweet potatoes and sorghum are mainly considered for food and cash. Other economic activities like sand mining, animal rearing, stone quarrying and brick making are also practiced but in smaller quantities.

In Karengyere trading centre parish, crop farming is not common because of limited land space for cultivation. Mainly brick making (15%) and sand mining (15%) are practiced in the available small fragmented plots. Other economic activities like stone quarrying and brick laying are also practiced but in small quantities.

The District Agricultural Officer reported that farmers in communities around Echuya central forest reserve have always been advised to plant agro forestry crops together with trees. However, only 15% have responded to plant crops with trees. He further explained to me that failure to adopt agro forestry in these Echuya parishes has greatly contributed to the encroachment of the forest reserve for survival by community members.

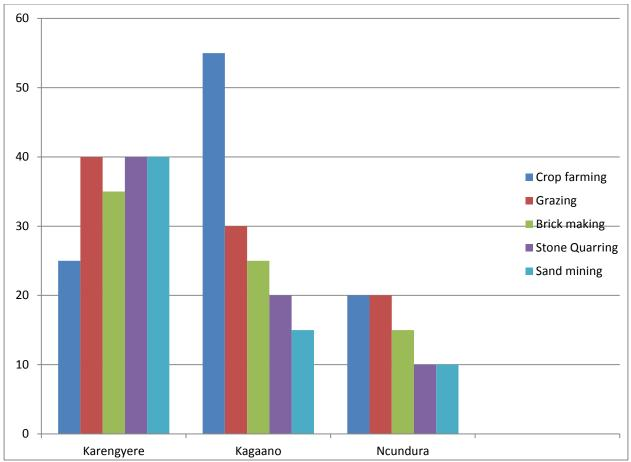
9

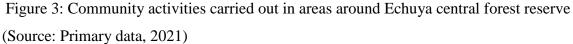
Parish	Community activities practiced in the areas						
	Crop	Grazing	Brick	Stone	Sand	Total	
	farming		making	Quarrying	mining		
Karengyere	25	40	35	40	40	180	
Kagaano	55	30	25	20	15	145	
Ncundura	20	20	15	10	10	75	
Total	100	90	75	70	65	400	

Table 3: Community activities practiced per parish Source: (Primary data, 2021)



Plate 1: Women in Kagaano Parish cultivating gardens





(G) CONCLUSION

Study findings highlighted that increasing forest resource extraction is a great socioeconomic and environmental challenge in Rubanda district. The expansion of Karengyere trading centre is projected to increase the multiplier effect of forest resource extraction due to increased population and emergence of congested housing units. This is presumed from a hypothesis that as an urban unit expands, there is likelihood in forest resources pressure of extraction.

Therefore, in an emerging trading centre like Karengyere, there is need for the development of early warning programmes, systems and proactive mechanisms that integrate all households and local authorities towards sustainable and feasible forest resource conservation and management. Basing on field observations and interviews, the increasing forest resource extraction could be as a result of increased population. Furthermore, areas with high population and much forest resources extraction could be harnessed through setting up local initiatives to regulate and control such activities by the local communities.

(H) RECOMMENDATIONS

According to the objective of the study, there is need to set up a local community activities regulation program or unit by the local authorities in trading centre's such as Karengyere to explore the opportunities for conserving and managing these resources and rethinking forest resources management strategy.

(J) ACKNOWEDGEMENTS

I would like to express my sincere thanks first and foremost to my co-author Ms. Ameria Nabukonde for her continuous technical contribution throughout this study. Special thanks go to Dr. Ambrose Mugisha and family for sponsoring this study. Finally great appreciation goes to the people of Muko Sub County especially the Batwa people of Echuya Central Forest Reserve who worked with me during the study. May the Almighty God bless you all of you.

(J) REFERENCES

- Banana and Tweheyo, 2001. The Ecological changes of Echuya afro montane bamboo forest, Uganda. December 2001 African Journal of Ecology 39(4):366-373
- Burton and Bartllet, 2009. Importance of practitioner research for teacher development. Published: 2009 DOI: https://dx.doi.org/10.4135/9780857024527
- De-vaus, (2013). Research Design in Social Research January 2001British Educational Research Journal 39(6) DOI:10.1016/S0020-7489(01)00040-2Publisher: SAGE
- Etyang .M. 2018. A step by Step Practical Guide to Mastering Research.
- FAO, 2015 Global Forest Resources Assessment 2015: How is the World's Forests Changing?FAO, Inter Departmental Working, 2015
- FAO, 2018 .The state of the world's forests. Forest pathways to sustainable development. Rome, Italy.
- FAO, 2019. The State of Food and Agriculture 2019. Moving forward on food loss and waste reduction. Rome. License: CC BY-NC-SA 3.0 IGO pp.122-165
- Geist and Lambin, 2018. Proximate Causes and Underlying Driving Forces of Tropical Deforestation. February 2018 BioScience 52(2):143-150 DOI:10.1641/0006-3568%282002%29052%5B0143:PCAUDF%5D2.0.CO;2
- Gustave, (2017). International forestry review and sustainable development. Publisher: Cambridge University Press DOI: https://doi.org/10.1017/CBO9780511626777.001
- Mertens, 2014. From natural forest to coffee agro forest: Implications for communities of large mammals in the Ethiopian highlands. December 2018
- Lawry, S. W. 2010. "Tenure Policy Towards Common Property Natural Resources in Sub-Saharan Africa." *Natural Resources Journal 30:403-404*.
- Tacconi, (2016). Strengthening policy research and development through foreign aid: the case of reducing deforestation and forest degradation in Indonesia. Australian Forestry, 80:3, 188-194, DOI: 10.1080/00049158.2017.1335579.
- MWE, 2014. The national state of environment report for Uganda. http://www.nemaug.org

- Laporte, 2017. Expansion of Industrial Logging in Central Africa. July 2007 Science 316(5830):1451 DOI:10.1126/science.1141057Source PubMed
- Turyahabwe, 2019. Total economic value of forest products and services in Uganda. 15 Sep 2019, 2019:192656 DOI: 10.1155/2013/192656 PMID: 24163614 PMCID: PMC3791690
- NEMA, 2016. State of the Environment Report for Uganda 2014. National Environment Management Authority (NEMA), Kampala.
- Plumptre et al 2003. Governance principles for protected areas in the 21th century: A discussion paper phase 2IUCN (ID: MON-071468)
- Poore, D. and Sayer, J. The Management of Tropical Moist Forest Lands: Ecological Guidelines. Gland, Switzerland and Cambridge, U. K.: International Union for Conservation of Nature, 2011.
- Kamugisha, 2016. Exploring the impacts of forest tenure reform on forest ecosystems and livelihoods. Pages 132-156 | published online: 21 Apr 2016.
- Sizer et al, 2015. Drivers of illegal and Destructive Forest Use. Publisher: International Union of Forest Research Organizations (IUFRO)
- Sven Wunder, (2014). Forests, Livelihoods, and Conservation: Broadening the Empirical Base. December 2014, Pages S1-S11
- Mukora CM, 2007. Common Property Resources. In DS. Tevera CM. Mukora (eds.), Environmental Policy Planning and Management in Southern Africa. Dept of Geography and Environmental Science: University of Zimbabwe. pp. 50-57.
- Tweheyo, 2018. Sampling in Qualitative Research: Improving the Quality of Research Outcomes in Higher Education. Makerere Journal of Higher Education ISSN: 1816-6822; 4(2) (2013) 169 185 DOI: http://dx.doi.org/10.4314/majohe.v4i2.4 © The Author(s) 2018 Reprints & permission:.
- UNEP, 2010. Environment Outlook for Latin America and the Caribbean. 374 pp. ISBN: 978-92-807-2956-6.